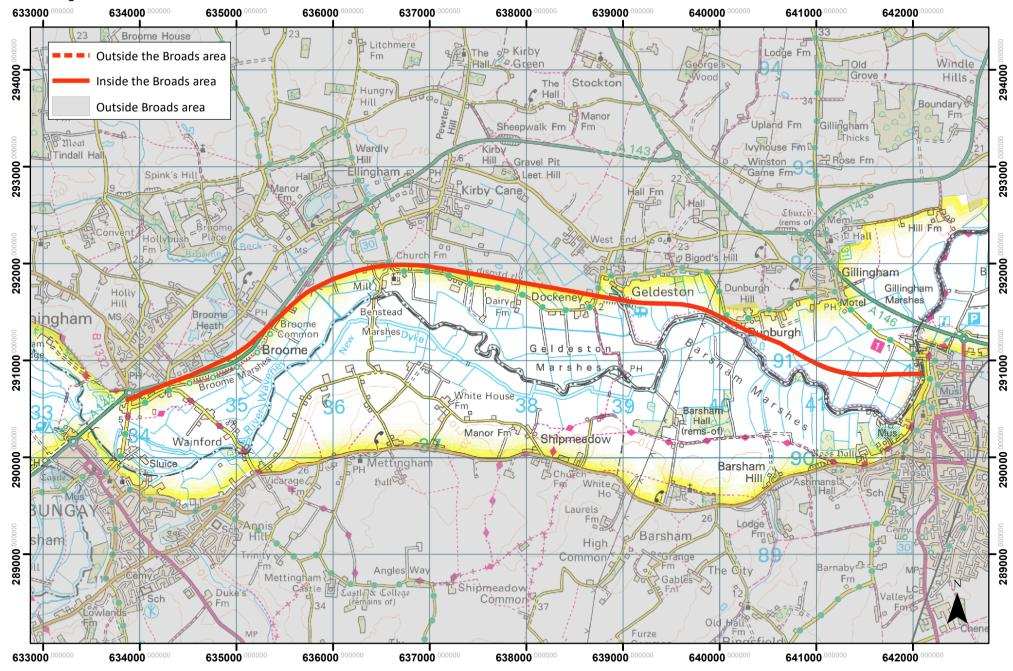
Broads Local Plan - Publication version - July 2017

PUBSSTRACKS: Former rail trackways

Ditchingham to Beccles

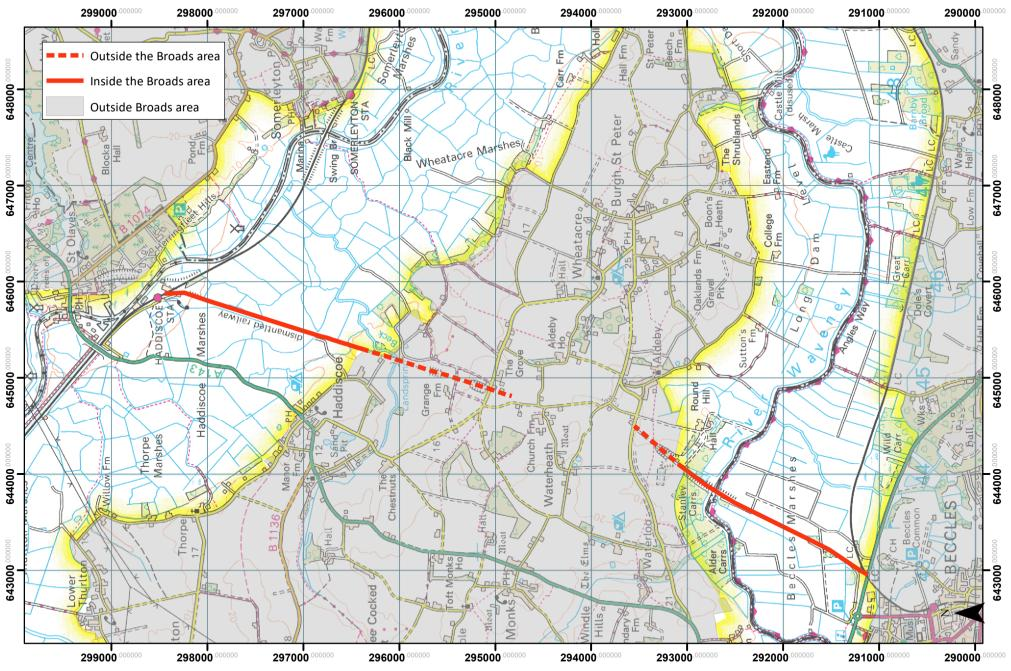


© Crown copyright [and database rights] 2017 OS 100021573. You are granted a non-exclusive, royalty free, revocable licence solely to view the Licensed Data for non-commercial purposes for the period during which the Broads Authority makes it available. You are not permitted to copy, sub-license, distribute, sell or otherwise make available the Licensed Data to third parties in any form.

Broads Local Plan - Publication version - July 2017

PUBSSTRACKS: Former rail trackways

Beccles to Haddiscoe

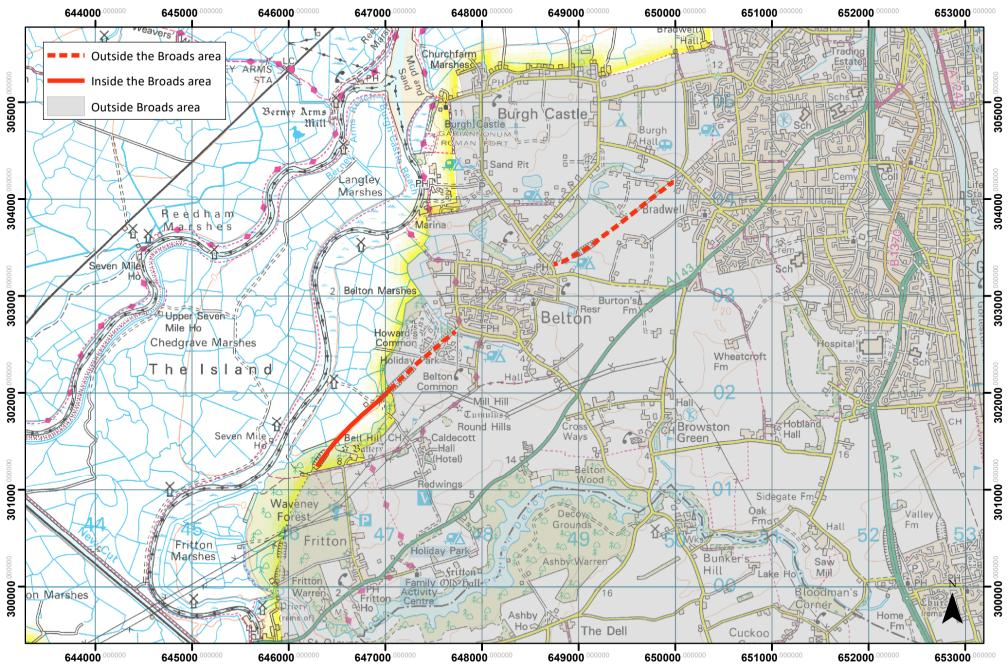


[©] Crown copyright [and database rights] 2017 OS 100021573. You are granted a non-exclusive, royalty free, revocable licence solely to view the Licensed Data for non-commercial purposes for the period during which the Broads Authority makes it available. You are not permitted to copy, sub-license, distribute, sell or otherwise make available the Licensed Data to third parties in any form.

Broads Local Plan - Publication version - July 2017

PUBSSTRACKS: Former rail trackways

Great Yarmouth to Fritton



© Crown copyright [and database rights] 2017 OS 100021573. You are granted a non-exclusive, royalty free, revocable licence solely to view the Licensed Data for non-commercial purposes for the period during which the Broads Authority makes it available. You are not permitted to copy, sub-license, distribute, sell or otherwise make available the Licensed Data to third parties in any form.