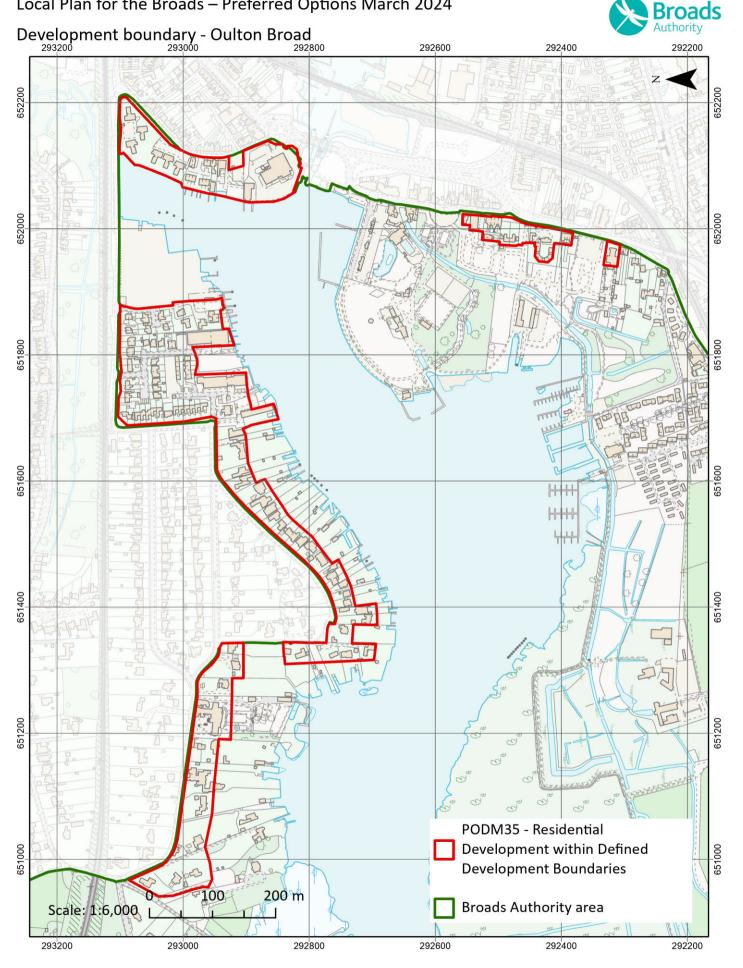
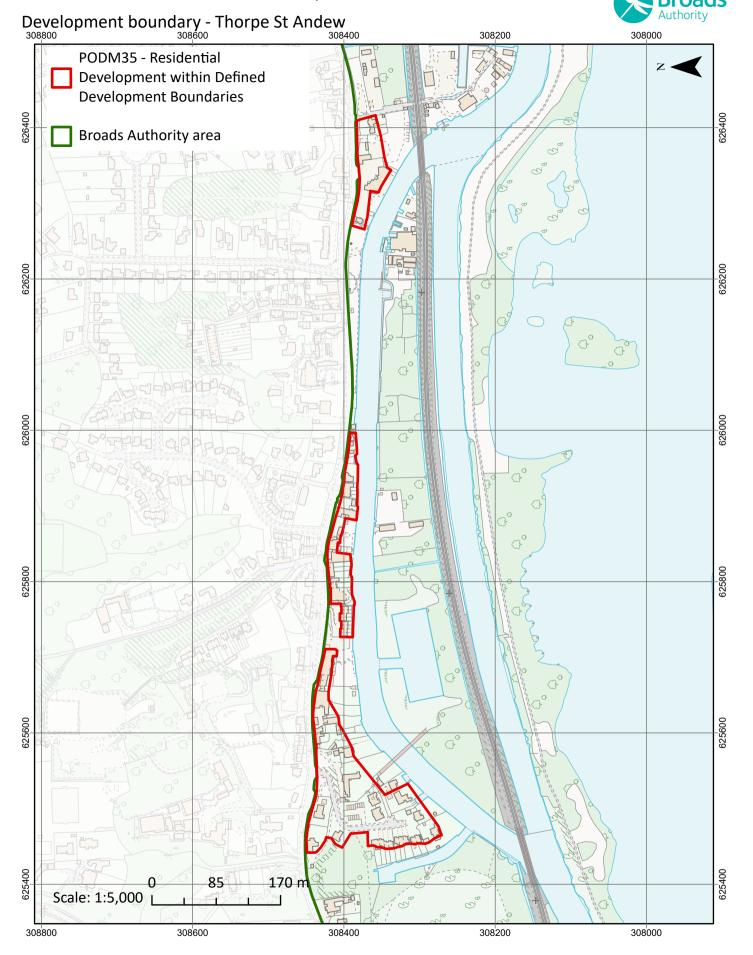
Local Plan for the Broads - Preferred Options March 2024



© Crown copyright [and database rights] 2024 OS AC0000814754. You are permitted to use this data solely to enable you to respond to, or interact with, the organisation that provided you with the data. You are not permitted to copy, sub-licence, distribute or sell any of this data to third parties in any form. ©Norfolk County Council (Norfolk Historic Environment Record).

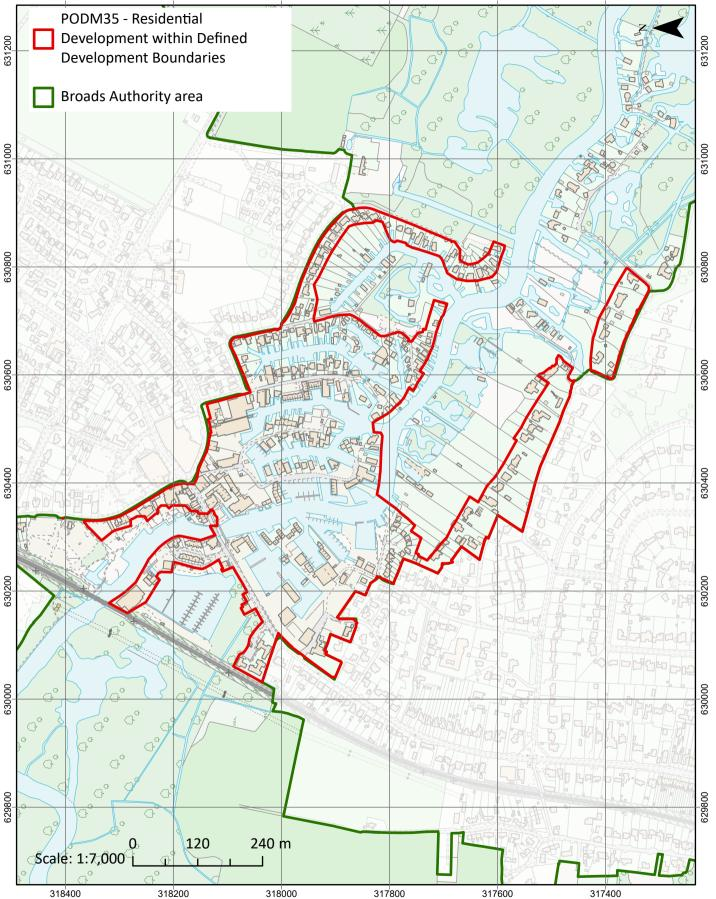
Local Plan for the Broads – Preferred Options March 2024



© Crown copyright [and database rights] 2024 OS AC0000814754. You are permitted to use this data solely to enable you to respond to, or interact with, the organisation that provided you with the data. You are not permitted to copy, sub-licence, distribute or sell any of this data to third parties in any form. ©Norfolk County Council (Norfolk Historic Environment Record).

Local Plan for the Broads - Preferred Options March 2024

Development boundary - Wroxham and Hoveton 318400 317800 317400 317600



© Crown copyright [and database rights] 2024 OS AC0000814754. You are permitted to use this data solely to enable you to respond to, or interact with, the organisation that provided you with the data. You are not permitted to copy, sub-licence, distribute or sell any of this data to third parties in any form. ©Norfolk County Council (Norfolk Historic Environment Record).