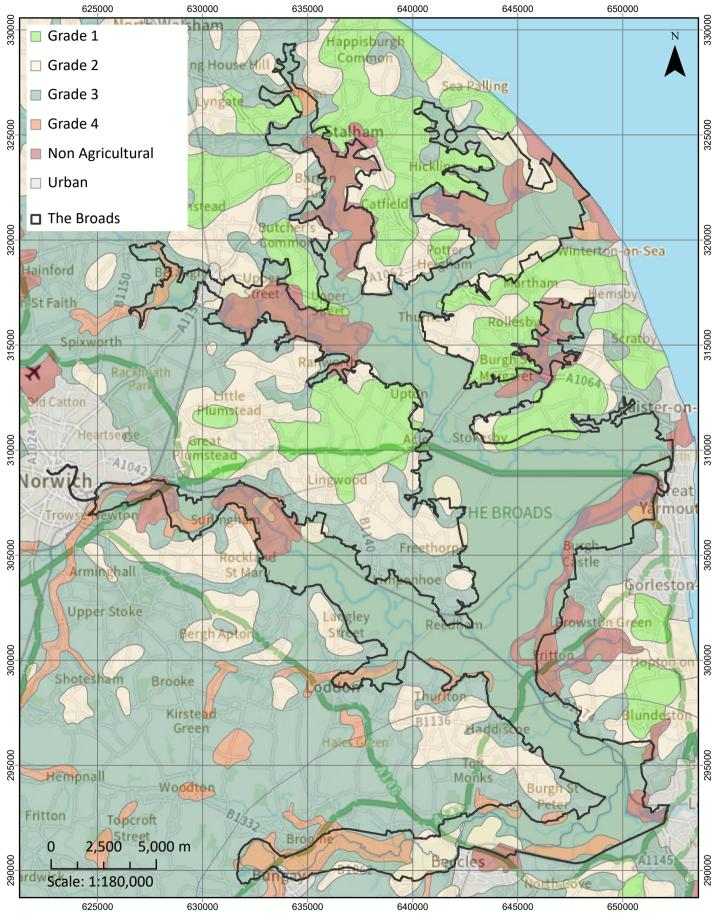
Provisional Agricultural Land Classification

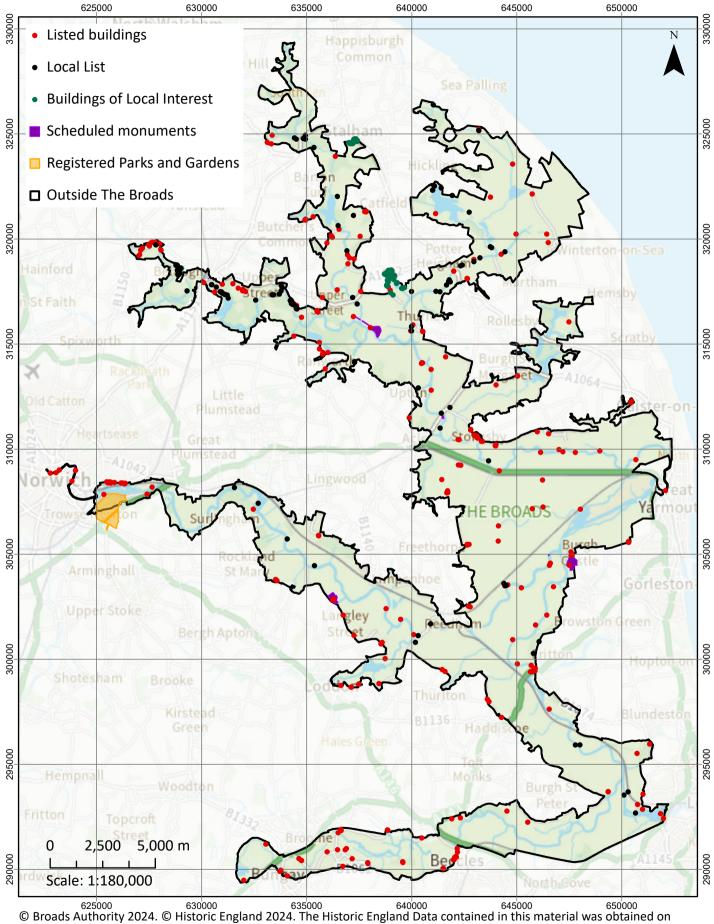




© Natural England copyright. Contains Ordnance Survey data © Crown copyright and database right 2024.

Heritage Designations

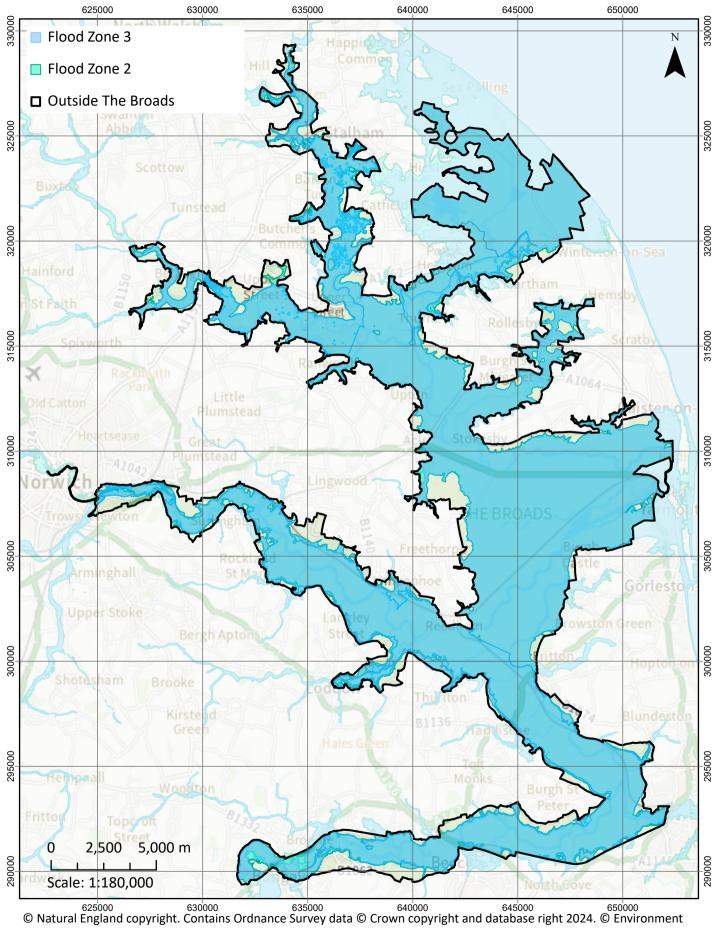




© Broads Authority 2024. © Historic England 2024. The Historic England Data contained in this material was obtained on 18/12/2023. The most publicly available up to date Historic England Data can be obtained from HistoricEngland.org.uk © Natural England copyright. Contains Ordnance Survey data © Crown copyright and database right 2024.

Flood



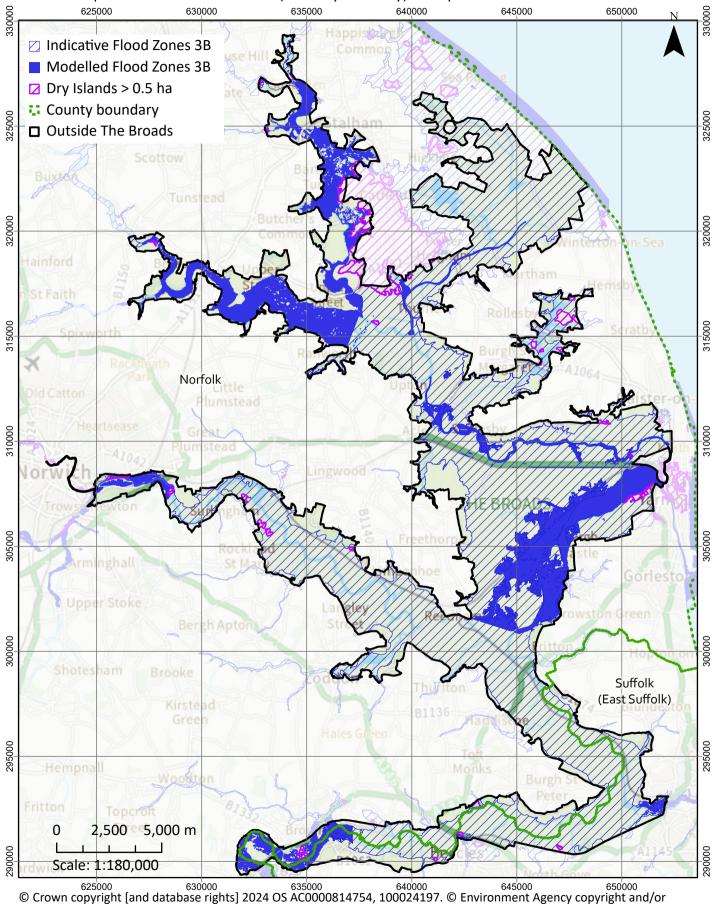


© Natural England copyright. Contains Ordnance Survey data © Crown copyright and database right 2024. © Environment Agency copyright and/or database right 2023. All rights reserved. Some features of this map are based on digital spatial data from the Centre for Ecology & Hydrology, © NERC (CEH). © Crown Copyright and Database Rights 2023 OS AC0000807064.

Strategic Flood Risk Assessment



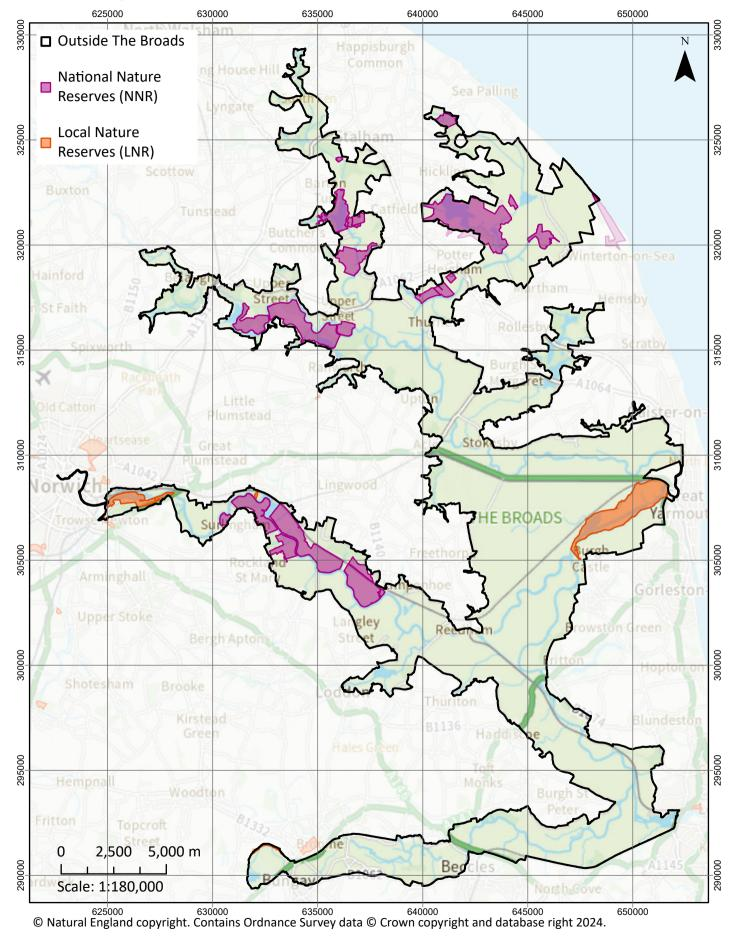
Norfolk SFRA published 2017. East Suffolk (formerly Waveney) SFRA published 2018



© Crown copyright [and database rights] 2024 OS AC0000814754, 100024197. © Environment Agency copyright and/or database right 2017, 2018. You are permitted to use this data solely to enable you to respond to, or interact with, the organisation that provided you with the data. You are not permitted to copy, sub-licence, distribute or sell any of this data to third parties in any form.

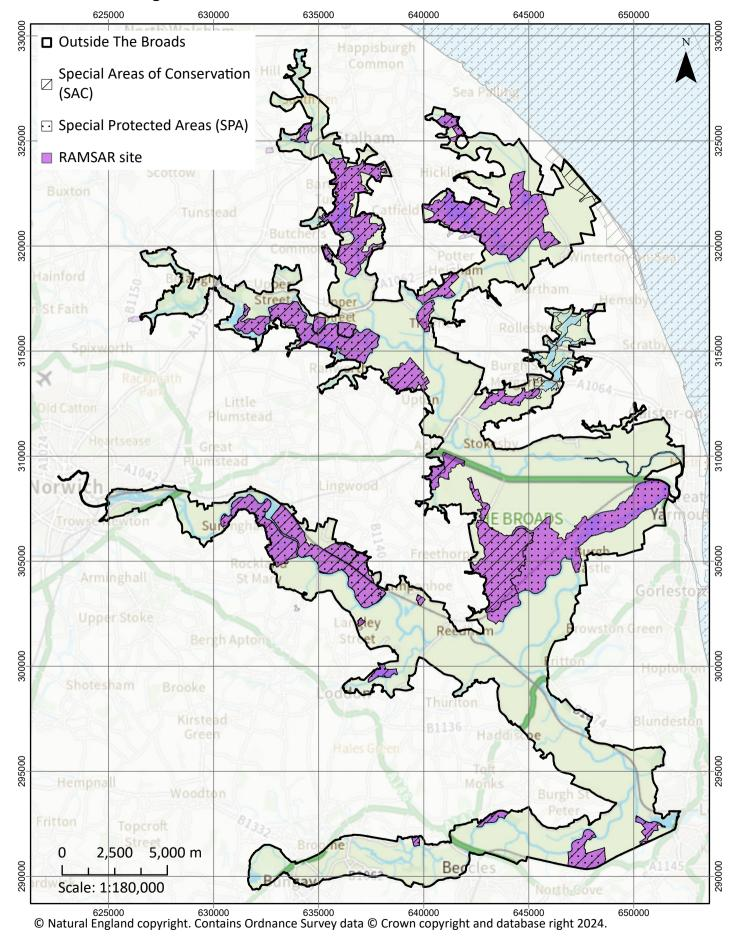
National Designations





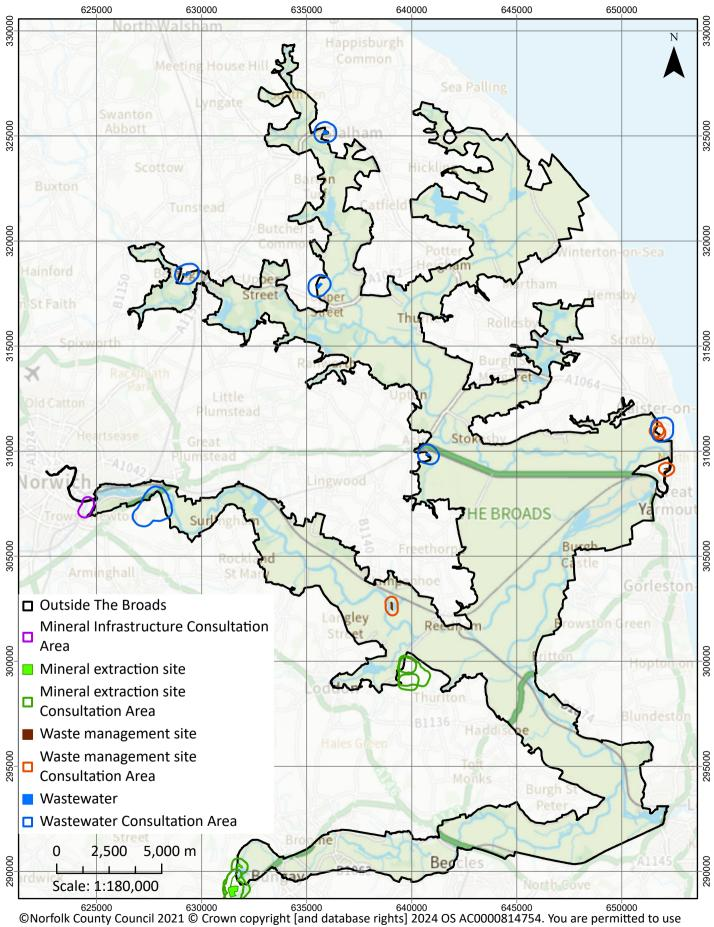
International Designations





Mineral & Waste sites





© Norfolk County Council 2021 © Crown copyright [and database rights] 2024 OS AC0000814754. You are permitted to use this data solely to enable you to respond to, or interact with, the organisation that provided you with the data. You are not permitted to copy, sub-licence, distribute or sell any of this data to third parties in any form.