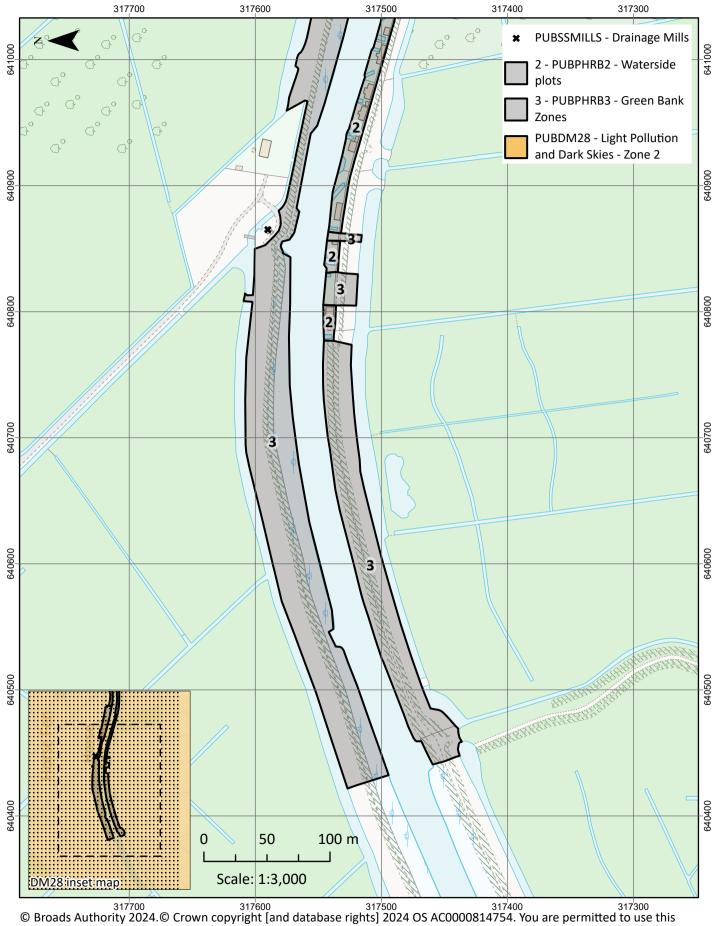
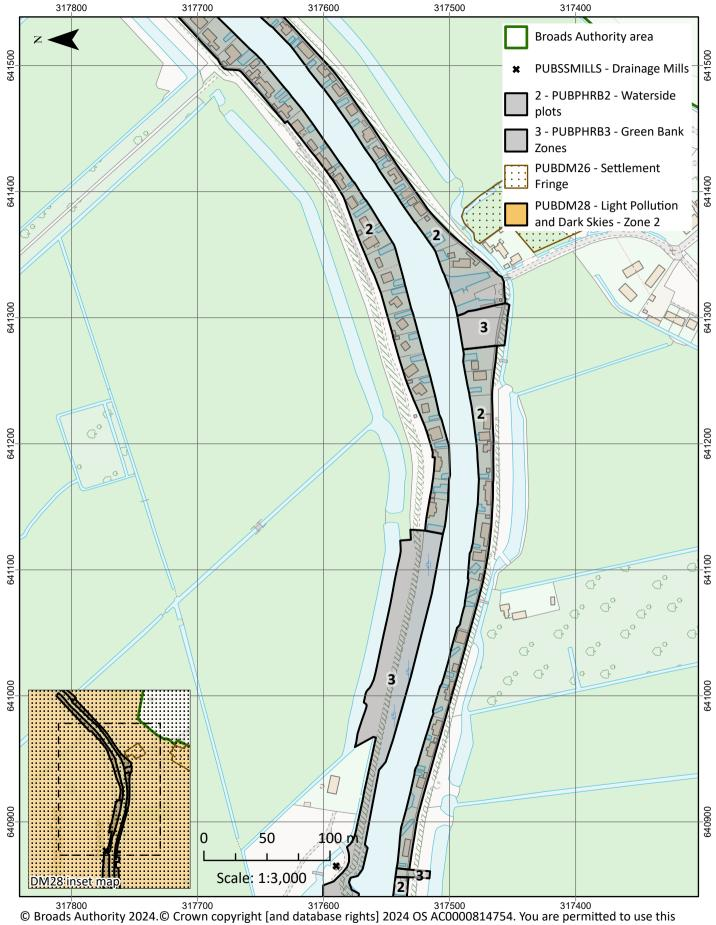
15a. Potter Heigham





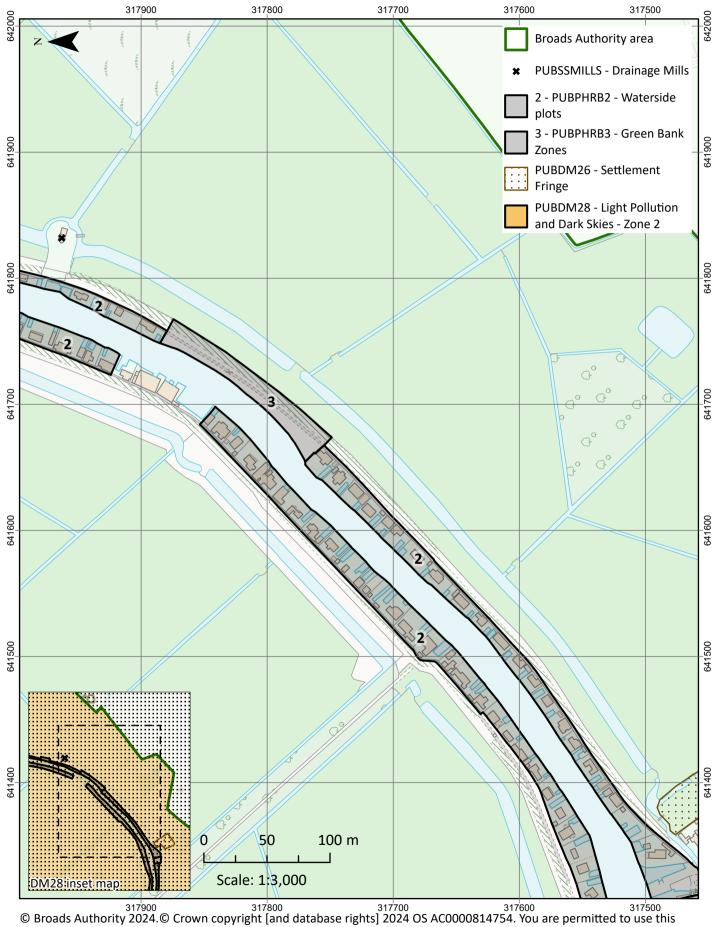
15b. Potter Heigham





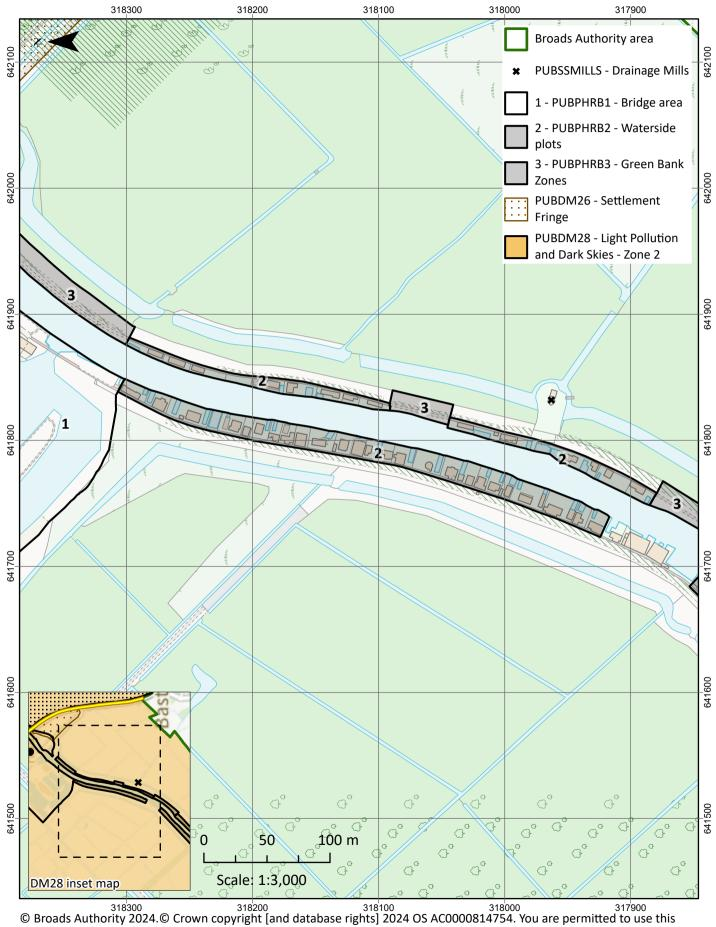
15c. Potter Heigham





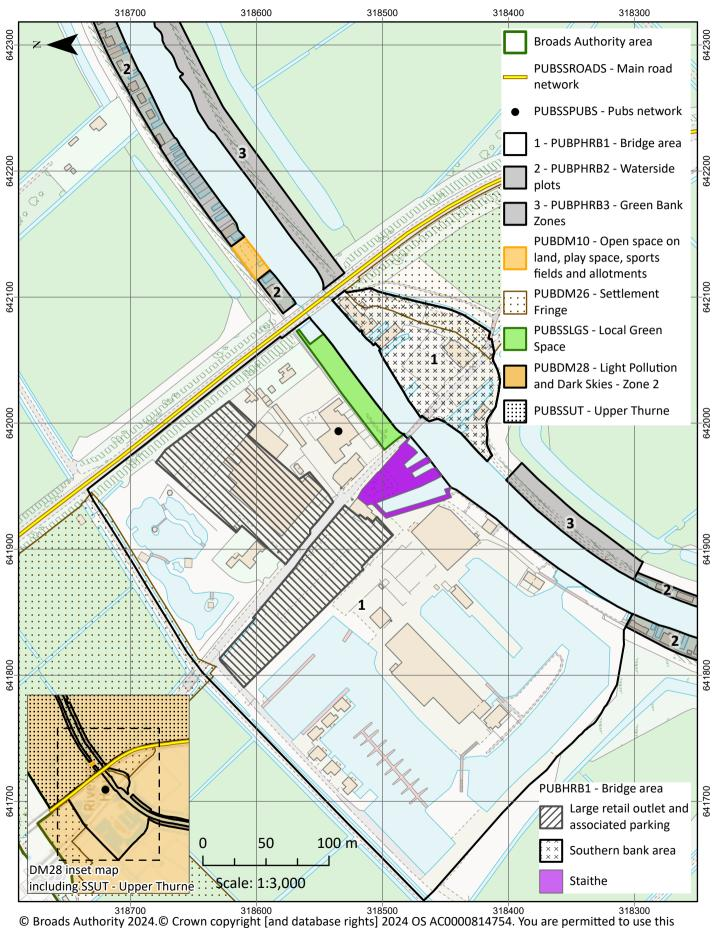
15d. Potter Heigham





15e. Potter Heigham

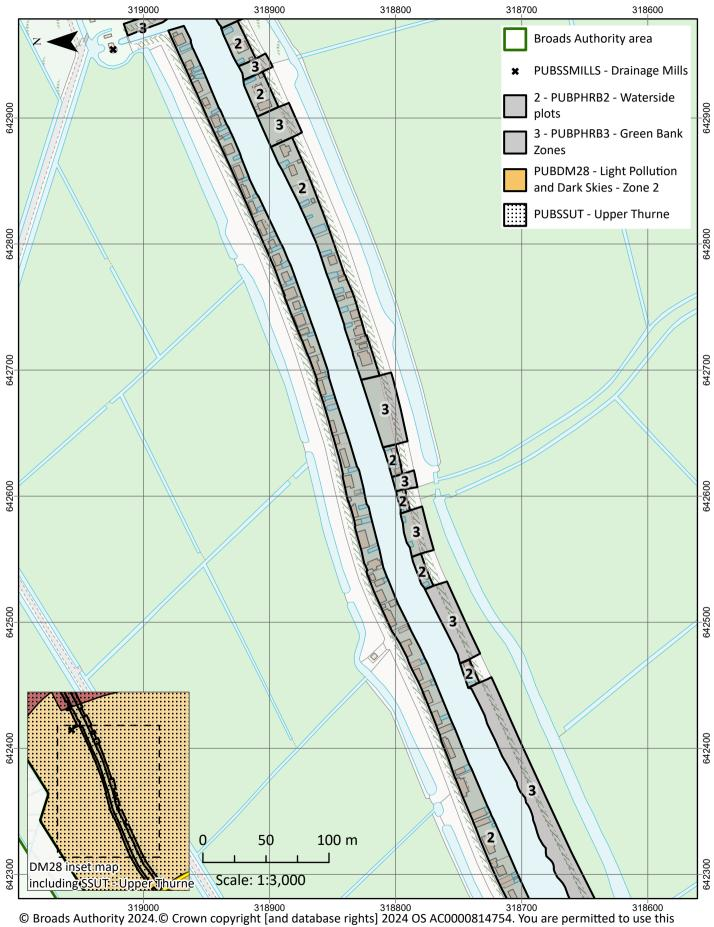




© Broads Authority 2024.© Crown copyright [and database rights] 2024 OS AC0000814754. You are permitted to use this data solely to enable you to respond to, or interact with, the organisation that provided you with the data. You are not permitted to copy, sub-license, distribute or sell any of this data to third parties in any form. ©Norfolk County Council (Norfolk Historic Environment Record).© Natural England copyright 2023.

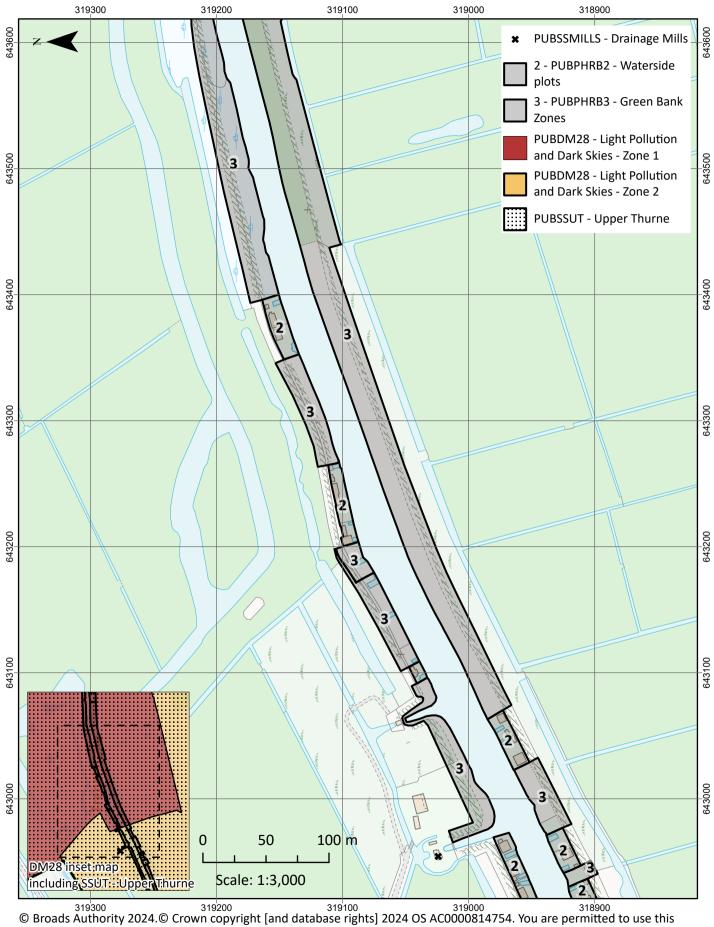
15f. Potter Heigham





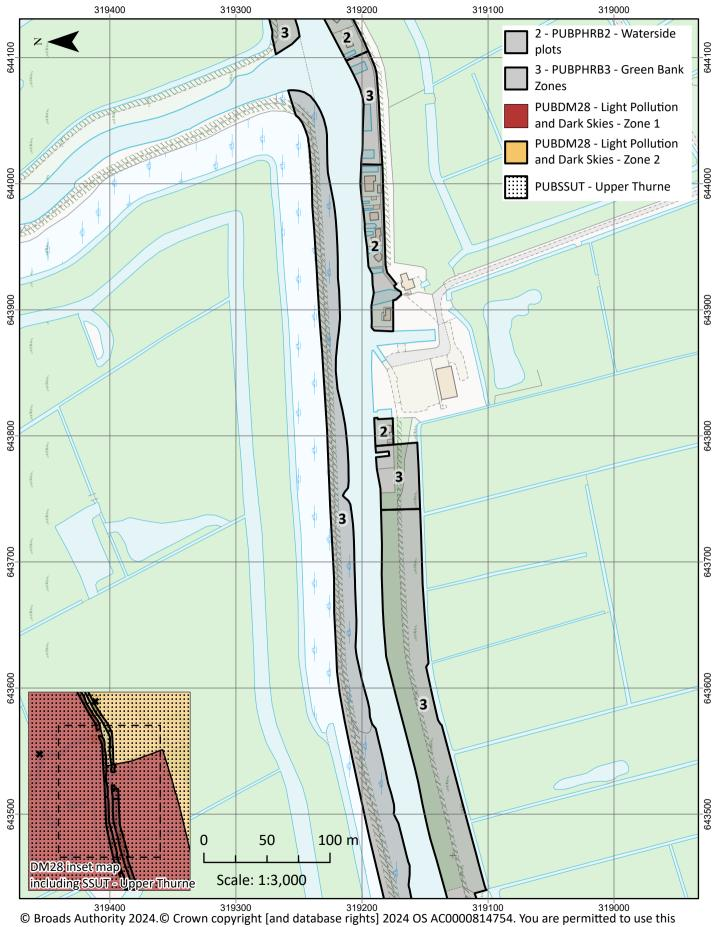
15g. Potter Heigham





15h. Potter Heigham

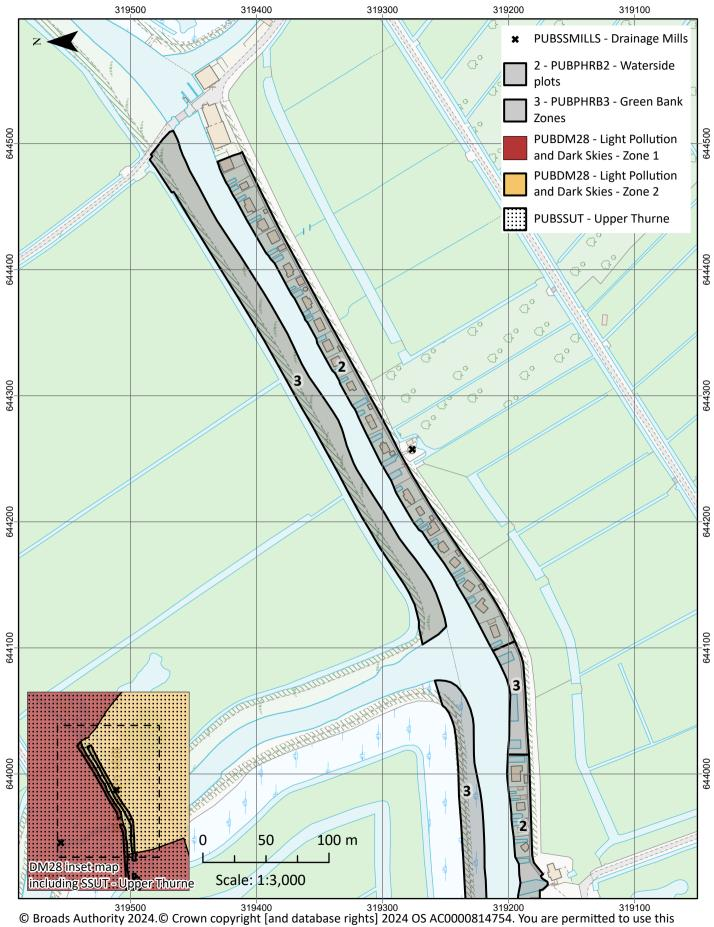




© Broads Authority 2024.© Crown copyright [and database rights] 2024 OS AC0000814754. You are permitted to use this data solely to enable you to respond to, or interact with, the organisation that provided you with the data. You are not permitted to copy, sub-license, distribute or sell any of this data to third parties in any form. ©Norfolk County Council (Norfolk Historic Environment Record).© Natural England copyright 2023.

15i. Potter Heigham





© Broads Authority 2024.© Crown copyright [and database rights] 2024 OS AC0000814754. You are permitted to use this data solely to enable you to respond to, or interact with, the organisation that provided you with the data. You are not permitted to copy, sub-license, distribute or sell any of this data to third parties in any form. ©Norfolk County Council (Norfolk Historic Environment Record).© Natural England copyright 2023.