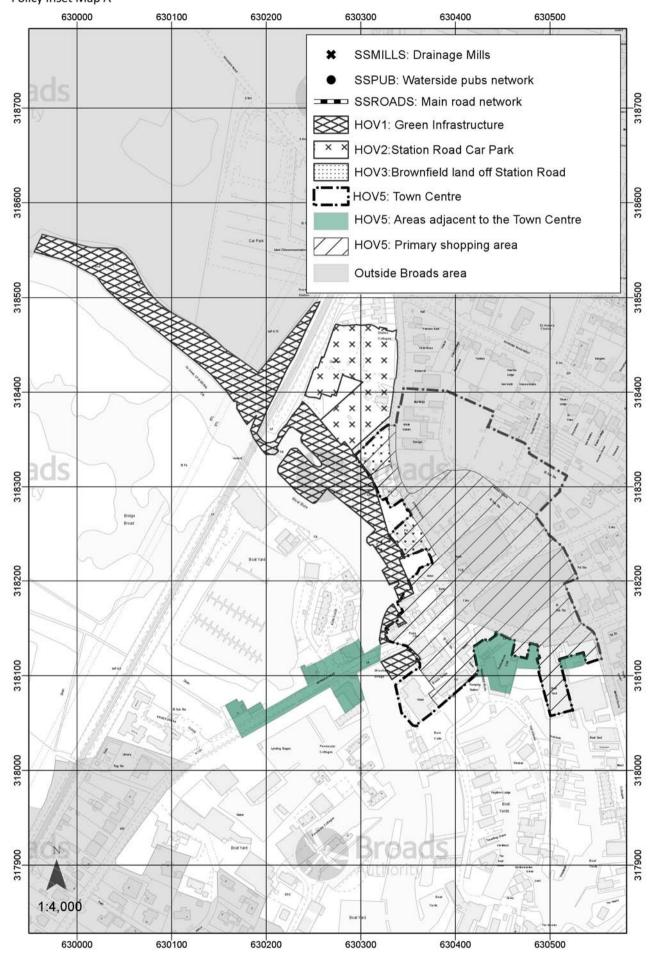


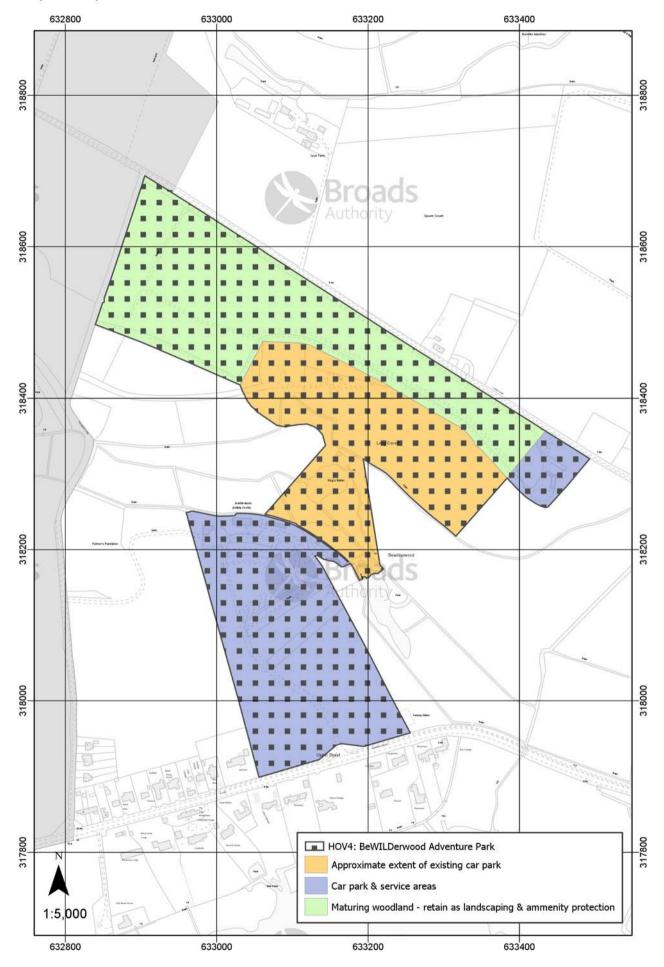
© Crown copyright [and database rights] 2019 Ordnance Survey 100021573. You are granted a non-exclusive, royalty free, revocable licence solely to view the Licensed Data for non-commercial purposes for the period during which the Broads Authority makes it available. You are not permitted to copy, sub-license, distribute, sell or otherwise make available the Licensed Data to third parties in any form. Third party rights to enforce the terms of this licence shall be reserved to Ordnance Survey.© Norfolk Historic Environment Record).

Local Plan for the Broads - May 2019 11A. HOVETON & WROXHAM Policy Inset Map A

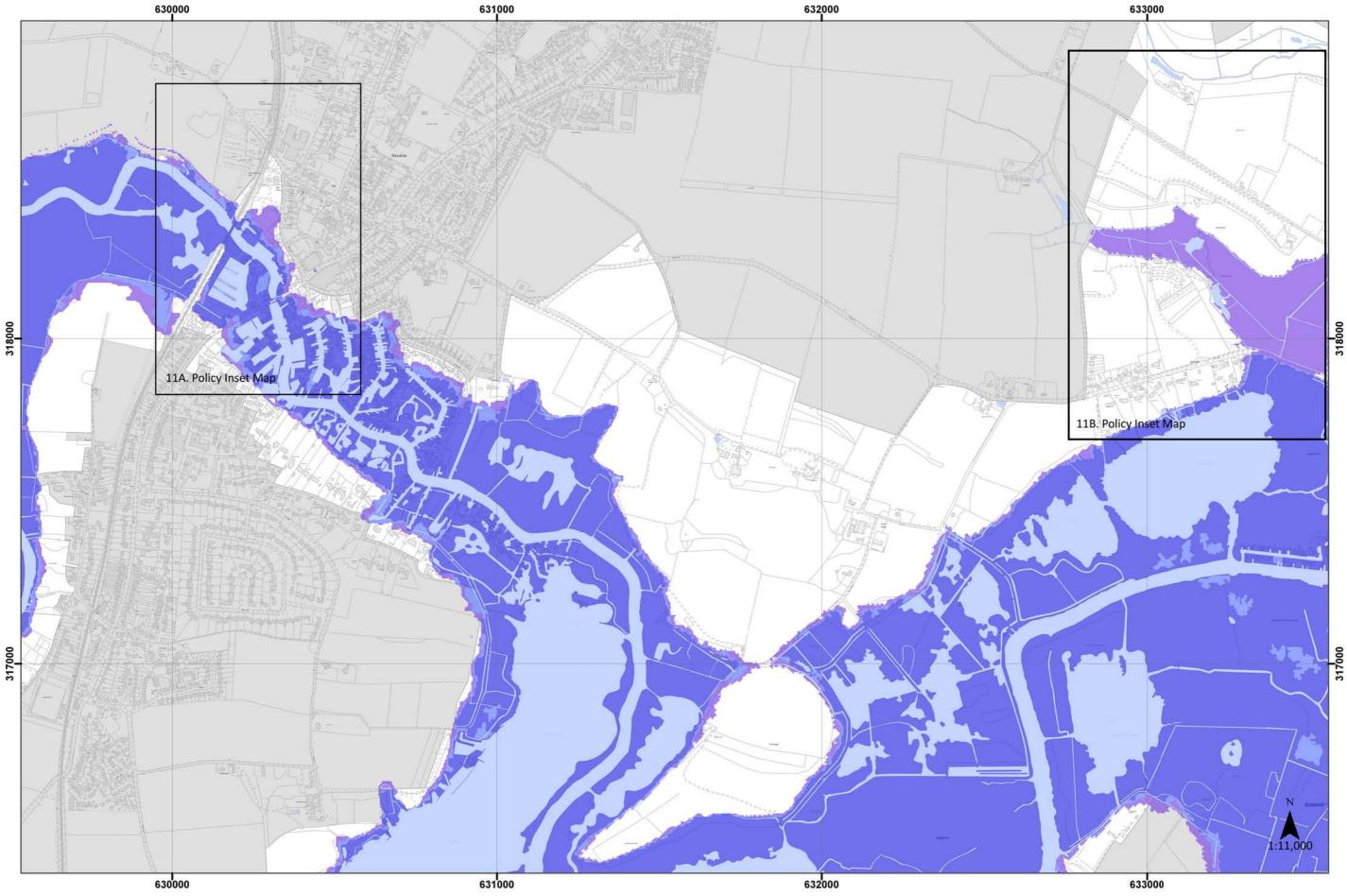


© Crown copyright [and database rights] 2019 Ordnance Survey 100021573. You are granted a non-exclusive, royalty free, revocable licence solely to view the Licensed Data for non-commercial purposes for the period during which the Broads Authority makes it available. You are not permitted to copy, sub-license, distribute, sell or otherwise make available the Licensed Data to third parties in any form. Third party rights to enforce the terms of this licence shall be reserved to Ordnance Survey.© Norfolk County Council (Norfolk Historic Environment Record).

## Local Plan for the Broads - May 2019 11. HOVETON & WROXHAM Policy Inset Map B

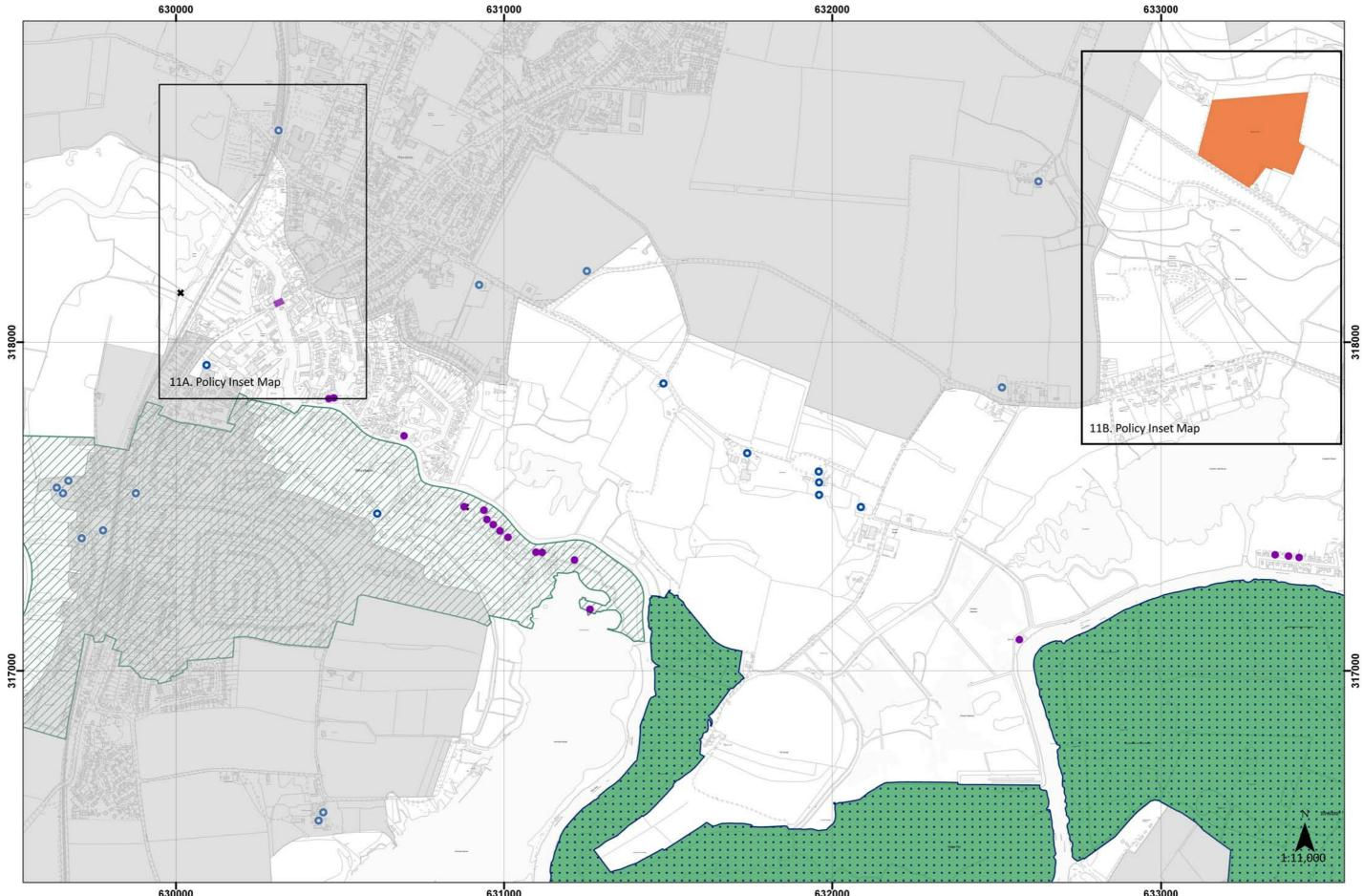


© Crown copyright [and database rights] 2019 Ordnance Survey 100021573. You are granted a non-exclusive, royalty free, revocable licence solely to view the Licensed Data for non-commercial purposes for the period during which the Broads Authority makes it available. You are not permitted to copy, sub-license, distribute, sell or otherwise make available the Licensed Data to third parties in any form. Third party rights to enforce the terms of this licence shall be reserved to Ordnance Survey.



© Crown copyright [and database rights] 2019, 2004. Ordnance Survey 100021573,100024198. You are granted a non-exclusive, royalty free, revocable licence solely to view the Licensed Data for non-commercial purposes for the period during which the Broads Authority makes it available. You are not permitted to copy, sublicense, distribute, sell or otherwise make available the Licensed Data to third parties in any form. Third party rights to enforce the terms of this licence shall be reserved to Ordnance Survey. © Environment Agency copyright and/or database right 2017. All rights reserved. Some features of this map are based on digital spatial data from the Centre for Ecology & Hydrology, © NERC (CEH).

## Local Plan for the Broads - May 2019 **11. HOVETON & WROXHAM** Nature Conservation Designations & Heritage Assets, plus Minerals & Waste Map



630000 © Crown copyright [and database rights] 2019. Ordnance Survey 100021573. You are granted a non-exclusive, royalty free, revocable licence solely to view the Licensed Data for non-commercial purposes for the period during which the Broads Authority makes it available. You are not permitted to copy, sub-license, distribute, sell or otherwise make available the Licensed Data to third parties in any form. Third party rights to enforce the terms of this licence shall be reserved to Ordnance Survey. © Historic England 2019. © Natural England 2019 Contains Ordnance Survey data. The Historic England GIS Data contained in this material was obtained on 24/04/2019. The most publicly available up to date Historic England GIS Data can be obtained from www.HistoricEngland.org.uk. © Norfolk County Council. © Suffolk Biological Records Service.